



# **Bushfire Threat Assessment**

## Lot 5 DP 823737, 257 Hermitage Road, Pokolbin NSW

Prepared by:

#### **RPS AUSTRALIA EAST PTY LTD**

PO Box 428 Hamilton NSW 2303

T: +61 2 4940 4200 F: +61 2 4961 6794

E: newcastle@rpsgroup.com.au

Client Manager: Matt Doherty Report Number: PR124712

Version / Date: Final / December 2014

Prepared for:

#### **BELFORD LAND CORPORATION PTY LTD**

C/: JBA Urban Planning Consultants Pty Ltd PO Box 375 North Sydney NSW 2059

T: (02) 9956 6962

E: GKirkby@jbaurban.com.au



#### **IMPORTANT NOTE**

Apart from fair dealing for the purposes of private study, research, criticism, or review as permitted under the Copyright Act, no part of this report, its attachments or appendices may be reproduced by any process without the written consent of RPS Australia East Pty Ltd. All enquiries should be directed to RPS Australia East Pty Ltd.

We have prepared this report for the sole purposes of Belford Land Corporation Pty Ltd ("Client") for the specific purpose of only for which it is supplied ("Purpose"). This report is strictly limited to the purpose and the facts and matters stated in it and does not apply directly or indirectly and will not be used for any other application, purpose, use or matter.

In preparing this report we have made certain assumptions. We have assumed that all information and documents provided to us by the Client or as a result of a specific request or enquiry were complete, accurate and up-to-date. Where we have obtained information from a government register or database, we have assumed that the information is accurate. Where an assumption has been made, we have not made any independent investigations with respect to the matters the subject of that assumption. We are not aware of any reason why any of the assumptions are incorrect.

This report is presented without the assumption of a duty of care to any other person (other than the Client) ("**Third Party**"). The report may not contain sufficient information for the purposes of a Third Party or for other uses. Without the prior written consent of RPS Australia East Pty Ltd:

- (a) this report may not be relied on by a Third Party; and
- (b) RPS Australia East Pty Ltd will not be liable to a Third Party for any loss, damage, liability or claim arising out of or incidental to a Third Party publishing, using or relying on the facts, content, opinions or subject matter contained in this report.

If a Third Party uses or relies on the facts, content, opinions or subject matter contained in this report with or without the consent of RPS Australia East Pty Ltd, RPS Australia East Pty Ltd disclaims all risk and the Third Party assumes all risk and releases and indemnifies and agrees to keep indemnified RPS Australia East Pty Ltd from any loss, damage, claim or liability arising directly or indirectly from the use of or reliance on this report.

In this note, a reference to loss and damage includes past and prospective economic loss, loss of profits, damage to property, injury to any person (including death) costs and expenses incurred in taking measures to prevent, mitigate or rectify any harm, loss of opportunity, legal costs, compensation, interest and any other direct, indirect, consequential or financial or other loss.

#### **Document Status**

Version	Purpose of Document	Orig	Review	Review Date
Draft	Draft for Client Review	LV	SG	5-12-2014
Final	Submission	LV	MD	8-12-2014

#### Approval for Issue

Name	Signature	Date
Matt Doherty	M'joholy)	8-12-2014

**BPD-PD Certification** 

Stuart Greville BPD-PD-26202



### Summary

RPS Australia East Pty Ltd (RPS) has been commissioned by Belford Land Corporation Pty Ltd to undertake a Bushfire Threat Assessment (BTA) to inform a Planning Proposal over land at Lot 5 DP 823737, 257 Hermitage Road, Pokolbin NSW.

The assessment aims to consider and assess the bushfire hazard and associated potential threats relevant to such a proposal, and to outline the minimum mitigative measures which would be required in accordance with the provisions of the *Planning for Bush Fire Protection*, 2006 that has been released and adopted through the *Environmental Planning & Assessment Amendment* (Planning for Bush Fire Protection) Regulation 2007 & the *Rural Fires Amendment Regulation 2007*.

In order to determine whether the proposed development is bushfire-prone, and if so, which setbacks and other relevant Bush Fire Protection Measures (BFPM) will be appropriate, this assessment adheres to the methodology and procedures outlined in "Planning for Bushfire Protection" (NSW Rural Fire Service, 2006) (hereafter referred to as 'PBP 2006').

This BTA found the land surrounding the site to support vegetation consistent with Forest and Woodland vegetation formation as described by PBP 2006.

In summary, the following key recommendations have been generated to enable the proposed development to comply with PBP 2006:

- Asset Protection Zones are required but will not be greater than 25m from the nearest bushfire hazard depending on the vegetation classification;
- Future dwellings within the site should have due regard to the specific considerations given in the BCA, which makes specific reference to the Australian Standard (AS3959 – 2009) construction of buildings in bushfire prone areas.
- Roads are to be constructed in accordance with PBP 2006 as outlined in section 3.3 of this report.
- Consideration should be given to landscaping and fuel loads on site to decrease potential fire hazards on site;
- Non-reticulated water supplies must comply with PBP 2006 to provide for firefighting operations, as outlined in section 3.4 of this report; and
- Any future gas connections must be established and maintained in accordance with AS1596 2002.

This assessment has been made based on the bushfire hazards in and around the site at the time of inspection and production (December 2014).

In conclusion, should the recommendations above be duly considered and incorporated, the bushfire hazard present should be reduced to a level considered necessary to provide an adequate level of protection to life and property of the site, however will not prevent a bushfire from occurring offsite or radiating from the site.

Finally, the implementation of the adopted measures and recommendations forwarded within this report comply with PBP (2006) and will contribute to the amelioration of the potential impact of any bushfire upon the development estate, but they do not and <u>cannot</u> guarantee that the area will <u>not</u> be affected by bushfire at some time.



# Terms and Abbreviations

Abbreviation	Meaning	
APZ	Asset Protection Zone	
AS2419 -2005	Australian Standard – Fire Hydrant Installations	
AS3959-2009	Australian Standard – Construction of Buildings in Bush Fire Prone Areas	
BCA	Building Code of Australia	
BRMC	Bushfire Risk Management Committee	
BFRMP	Bush Fire Risk Management Plan	
BPA	Bush Fire Prone Area (Also Bushfire Prone Land)	
BPL	Bush Fire Prone Land	
BPL Map	Bush Fire Prone Land Map	
BPMs	Bush Fire Protection Measures	
ВТА	Bushfire Threat Assessment	
EPA Act	NSW Environmental Planning and Assessment Act 1979	
FDI	Fire Danger Index	
FMP	Fuel Management Plan	
ha	hectare	
IPA	Inner Protection Area	
LEP	Local Environment Plan	
LGA	Local Government Area	
OPA	Outer Protection Area	
PBP	Planning for Bushfire Protection 2006	
RF Act	Rural Fires Act 1997	
RF Regulation	Rural Fires Regulation	
RPS	RPS Australia East Pty Ltd	



## Contents

SUM	MARY	<i>/</i>		
TERI	MS AN	ND ABBF	REVIATIONS	IV
1.0	INTF	RODUCT	TON	7
	1.1	Site Particulars		7
	1.2	Descri	ption of Proposal	9
	1.3	Object	tives of Assessment	9
2.0	BUS	HFIRE H	HAZARD ASSESSMENT	10
	2.1	Vegeta	ation Assessment	10
		2.1.1	Methodology	10
		2.1.2	Predominant Vegetation Formation	10
	2.2	Effecti	ve Slope Assessment	14
		2.2.1	Methodology	14
		2.2.2	Effective Slope	14
	2.3	Signifi	cant Environmental Features	14
	2.4	Signifi	cant Threatened Species	14
	2.5	Cultura	al Significance	15
	2.6	Bushfi	ire Risk Management Plan	15
3.0	BUS	HFIRE P	PROTECTION MEASURES	18
	3.1	Asset	Protection Zones	18
		3.1.2	IPA (Inner Protection Area)	18
		3.1.3	OPA (Outer Protection Area)	19
		3.1.4	Determining the Appropriate Setbacks	19
	3.2	Dwelli	ng Design and Construction	20
		3.2.1	Bushfire Attack Level for the Proposed Development	20
	3.3	Acces	s	21
	3.4	Water		22
	3.5	Gas		22
	3.6	Fire Fig	ghting Capability	23
	3.7	Lands	caping	23
	3.8	Vegeta	ation Fuel Management	23
4.0	CON	ICLUSIO	N AND RECOMMENDATIONS	25
5.0	BIBL	IOGRAF	PHY	26
Ta	bles	5		
Table	e 1 Ve	getation	Classification surrounding the site	10
Table	e 2 Ve	getation	Classification within the site	10



Table 3 Slope Assessment of Vegetation Surrounding the Site	14
Table 4 Slope Assessment of Vegetation within the Site	14
Table 5 Bushfire Management Zones	15
Table 6 Asset specific treatments used in the Singleton BFMC area	16
Table 7 Required APZ	19
Table 8 Required BAL (AS 3959-2009)	20
Figures	
Figure 1 Site Location	
Figure 2 Bushfire Prone Land Map of the Site	9
Figure 3 Vegetation Classification surrounding the site	12
Figure 4 Vegetation Classification within the site	13
Figure 5 Singleton Bushfire Risk Management Plan	16
Figure 6 Components of an APZ (PBP 2006)	18

# **Appendices**

Appendix 1 Site Plan
Appendix 2 AHIMS



#### 1.0 Introduction

RPS has been engaged by Belford Land Corporation to undertake a Bushfire Threat Assessment (BTA) to inform a Planning Proposal over land at Lot 5 DP 823737, 257 Hermitage Road, Pokolbin NSW, hereafter referred to as the 'site' (**Figure 1**).

The assessment aims to consider and assess the bushfire hazard and associated potential threats relevant to such a proposal, and to outline the minimum mitigative measures which would be required in accordance with the provisions of the *Planning for Bush Fire Protection*, 2006 that has been released and adopted through the *Environmental Planning & Assessment Amendment* (Planning for Bush Fire Protection) Regulation 2007 & the *Rural Fires Amendment Regulation 2007*.

In order to determine whether the proposed development is bushfire-prone, and if so, which setbacks and other relevant Bush Fire Protection Measures (BFPM) will be appropriate, this assessment adheres to the methodology and procedures outlined in "Planning for Bushfire Protection" (NSW Rural Fire Service, 2006) (hereafter referred to as 'PBP 2006').

#### I.I Site Particulars

**Locality** Lot 5 DP 823737, 257 Hermitage Road, Pokolbin.

**LGA** Singleton City Council

Area Approximately 304.9 ha.

**Zoning** The land is currently zoned as RU1 Primary Production by Singleton Council (2013).

**Boundaries** The site is surrounded by a combination of native vegetation, cleared lands and

rural residential properties.

Current Land Use The land is currently vacant cleared land with remnant vegetation but has previously

been utilised for stock grazing.

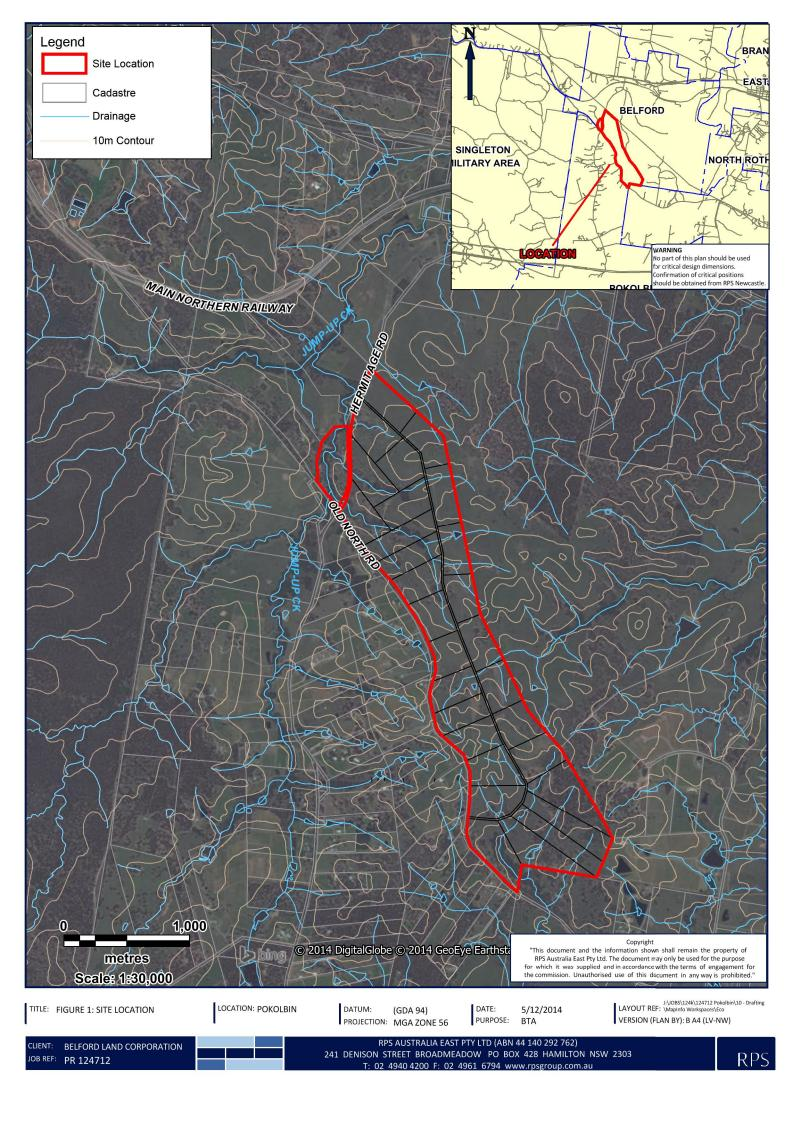
**Topography**The site is displays many undulating hills with a gully depression running from the

north west down the centre to the south.

Climate / Fire History The site lies within a geographical area with a Fire Danger Index (FDI) rating of 100.

Extreme bushfire weather is therefore associated with long periods of drought, high temperatures, low humidity and gusty often north-westerly winds. The site is classified by Singleton City Council as Vegetation Category 1, Vegetation Category

2 and Vegetation Buffer on the Bushfire Prone Land Map (2014) Figure 2.





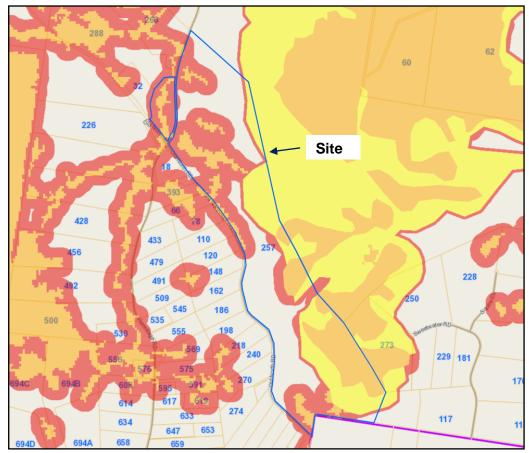


Figure 2 Bushfire Prone Land Map of the Site

#### 1.2 Description of Proposal

The proposed activity is to rezone the 304.9 ha site from RU1 Primary Production to RU4 Primary Production Small Lots. The planning proposal also seeks to permit a range of lot sizes ranging in area from 2 to 9 ha to permit approximately 50 lots to facilitate tourism, horticulture, viticulture and rural residential purposes (JBA 2014).

A site plan for development of the proposal is contained in Appendix 1.

#### 1.3 Objectives of Assessment

This assessment has been undertaken in accordance with clause 44 of the RF Regulation 2008. This BTA also addresses the six key Bush Fire Protection Measures (BFPMs) in a development assessment context being:

- (1) The provision of clear separation of buildings and bush fire hazards, in the form of fuel-reduced Asset Protection Zones (and their components being Inner Protection Areas and Outer Protection Areas);
- (2) Construction standards and design (Bushfire Attack Levels);
- (3) Appropriate access standards for residents, fire-fighters, emergency workers and those involved in evacuation;
- (4) Adequate water supply and pressure;
- (5) Emergency management arrangements for fire protection and / or evacuation; and
- (6) Suitable landscaping, to limit fire spreading to a building.



#### 2.0 Bushfire Hazard Assessment

#### 2.1 Vegetation Assessment

#### 2.1.1 Methodology

Vegetation classification over the site has been carried out as follows:

- Aerial Photograph Interpretation to map the vegetation classification and extent;
- On site vegetation assessment; and
- Reference to regional vegetation community mapping.

In accordance with PBP (2006), an assessment of the vegetation over a distance of 140m in all directions from the site was undertaken. Additionally, an assessment of the vegetation within the site has been undertaken to display the potential hazards for any proposed future developments. Vegetation that may be considered a bushfire hazard was identified in all directions from and within the site. The vegetation classification is based on the revised Appendix 3 of PBP (2006).

Refer to **Table 1** and **Figure 3** for vegetation classification surrounding the site, and **Table 2** and **Figure 4** for vegetation classification within the site.

#### 2.1.2 Predominant Vegetation Formation

Table 1 Vegetation Classification surrounding the site

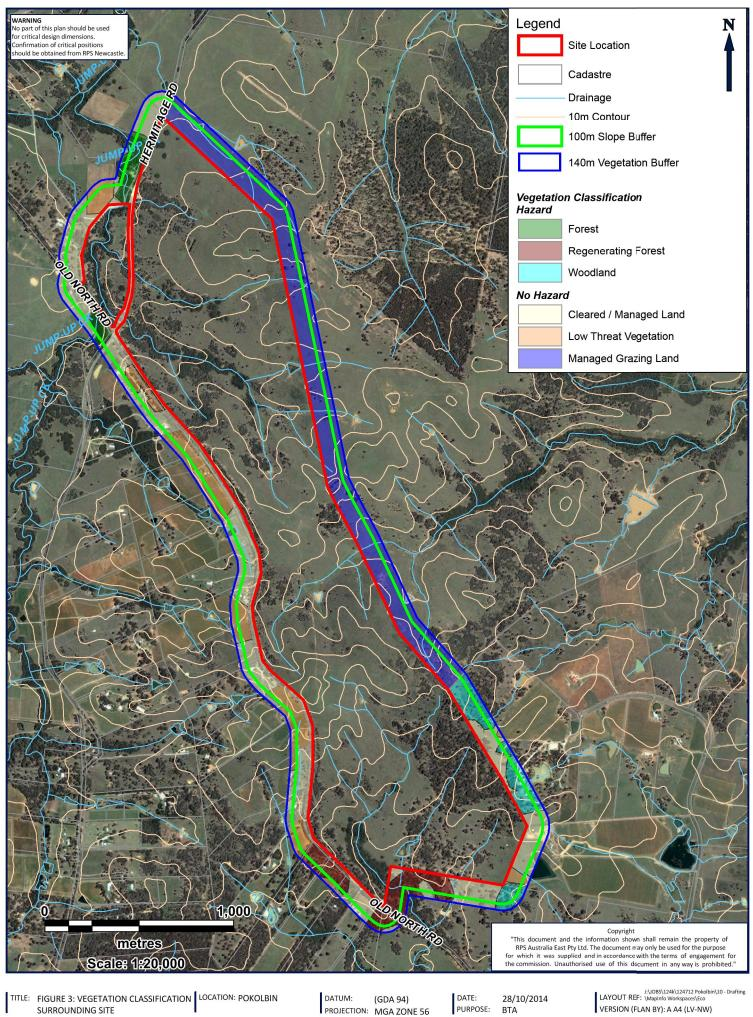
Direction	Vegetation Description	Classification of Vegetation Formations (PBP 2006)	
North	Cleared lands and vegetation	No Hazard/ Hazard (Forest)	
East	Managed Grazing Lands	No Hazard	
Southeast	Vegetation	Hazard (Woodland)	
South	Vegetation, vineyards and managed lands	Hazard (Woodland) and Low Threat Vegetation	
Southwest	Vegetation and managed lands	Hazard (Woodland)	
West	Rural residential properties and vineyards	No Hazard/Low Threat Vegetation	
Northwest	Vegetation	Hazard (Regenerating Forest)	

**Table 2 Vegetation Classification within the site** 

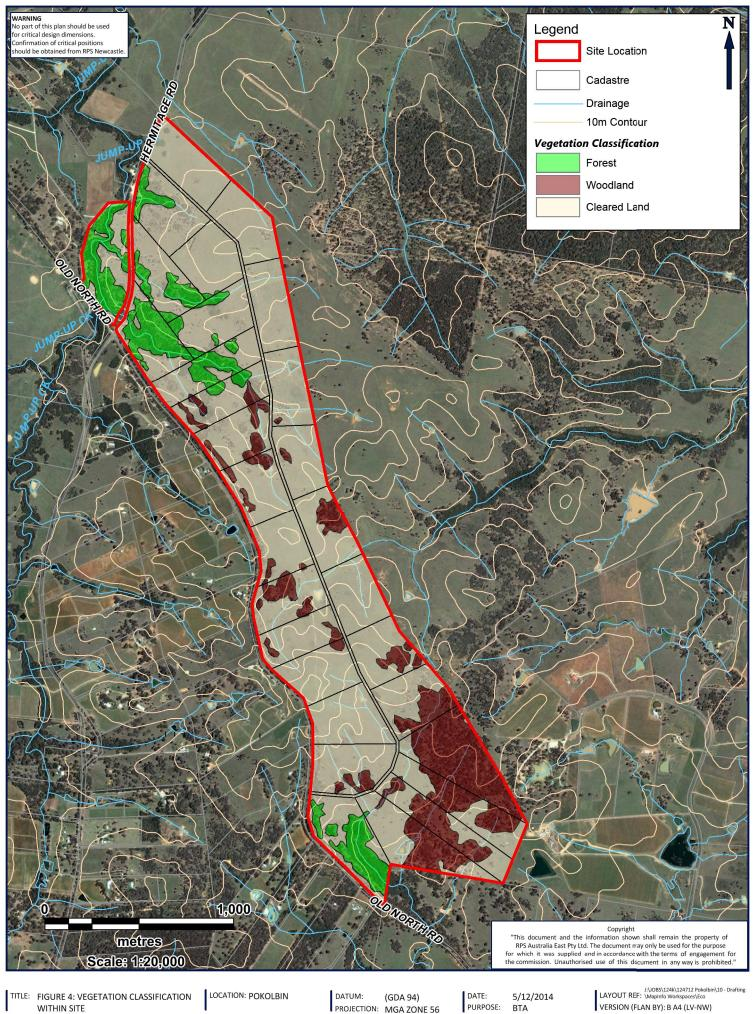
Direction	Vegetation Description	Classification of Vegetation Formations (PBP 2006)
North	Vegetation and cleared/managed lands	Hazard (Forest)/No Hazard
East	Vegetation and cleared/managed lands	Hazard (Forest)/No Hazard
South	Vegetation and cleared/managed lands	Hazard (Woodland)/No Hazard



Direction	Vegetation Description	Classification of Vegetation Formations (PBP 2006)
Southwest	Vegetation	Hazard (Forest )
West	Cleared/managed lands	No Hazard



BELFORD LAND CORPORATION JOB REF: PR 124712



BELFORD LAND CORPORATION JOB REF: PR 124712

PROJECTION: MGA ZONE 56

BTA

VERSION (FLAN BY): B A4 (LV-NW)



#### 2.2 Effective Slope Assessment

#### 2.2.1 Methodology

Slope assessment has been undertaken as follows:

- Aerial Photograph Interpretation in conjunction with analysis of electronic contour maps with a contour interval of 2m; and
- On site slope inspection.

In accordance with PBP 2006, an assessment of the slope affecting the bushfire behaviour was undertaken for a distance of 100m from the edge of the site boundary in the direction of the bushfire hazard.

The slopes leading away from the site in the direction of the identified bushfire threats have been evaluated to identify both the average slope and by identifying the maximum slope present. These values help determine the level of gradient which will most significantly influence the fire behaviour of the site.

#### 2.2.2 Effective Slope

The slopes of the bushfire hazard surrounding the site and within the site are documented in **Table 3** and **Table 4** respectively below.

	<del>-</del>	
Direction of Vegetation	Vegetation Type	Slope Classes
North	Forest	Flat
Southeast	Regenerating Forest	0-<5° Downslope
South	Woodland	0-<5° Downslope
Southwest	Regenerating Forest	0-<5° Downslope
Northwest	Forest	Flat

Table 3 Slope Assessment of Vegetation Surrounding the Site

Direction of Vegetation	Vegetation Type	Slope Classes
North	Forest	Flat/ Upslope and 0-<5° Downslope
East	Forest	Flat/ Upslope and 0-<5° Downslope
South	Woodland	Flat/ Upslope and 0-<5° Downslope
Southwest	Forest (Riparian)	Flat/ Upslope and 0-<5° Downslope

#### 2.3 Significant Environmental Features

Site surveys were undertaken in October 2014 by RPS Ecologists to detect significant Environmental Features across the Site. No significant environmental features such as riparian corridors, SEPP wetlands or rainforests, Koala habitat, areas of geological interest, steep lands, national parks or land slip areas were identified on site.

#### 2.4 Significant Threatened Species

A search of the Atlas of NSW Wildlife Database was conducted on 24<sup>th</sup> October 2014 in addition to ecological surveys. The Atlas includes records of threatened species listed under both the NSW *Threatened Species Act 1995* and the Commonwealth *Environment Protection and Biodiversity Conservation Act 1999*. One threatened fauna species, namely the Speckled Warbler (*Chthonicola sagittatus*), listed as vulnerable



under the TSC Act, was identified during ecological surveys. Additionally, two Endangered Ecological Communities listed as Vulnerable under the TSC Act were identified on site. No threatened flora species were identified on site.

#### 2.5 Cultural Significance

A search of The Aboriginal Heritage Information Management System (AHIMS) (**Appendix 2**) confirmed that there is one record of an Aboriginal Site within or near the site. It is recommended that suitably qualified consultants undertake Archaeological investigations prior to development upon the site to ensure that any culturally significant sites or artefacts are retained and not impacted upon.

#### 2.6 Bushfire Risk Management Plan

The RF Act requires each bushfire management committee to prepare a bushfire risk management plan for a nominated area; commonly defined by local government area boundaries. The Singleton Bushfire Management Committee developed the Singleton Bush Fire Risk Management Plan (BFRMP) which was endorsed in November 2009 and finally approved in March 2011. The BFRMP investigated the community assets in the Singleton Local Government Area and ranked them according to the assessed bushfire risk and the likely consequence of a bushfire attack.

BFRMPs are often not site specific, and individual sites or development do not have a statutory obligation to prepare a BFRMP, however it is often recommended as part of preparedness, a BFRMP is prepared.

#### Singleton Bush Fire Risk Management Plan

The proposed Development does not fall within any recognised assets in the Singleton BFRMP, however it falls within the Singleton Military Area.

A description of the different bushfire management zones are described in **Table 5** below.

**Table 5 Bushfire Management Zones** 

Zone	Purpose	Suppression Objectives (s)	Zone characteristics
Asset Protection Zone (APZ)	To protection human life, property and highly valued public assets and values.	To enable the safe use of Direct Attack suppression strategies within the zone.	As per RFS document Standards for Asset Protection Zones.
Strategic Fire Advantage Zone (SFAZ)	To provide strategic areas of fire protection advantage which will reduce the speed and intensity of bushfires and reduce the potential for spot fire development; To aid containment of wildfires to existing management boundaries.	To improve the likelihood and safe use of:  Parallel Attack suppression strategies with the zone. and/or Indirect Attack (back burning) in high to very high fire weather conditions within the zone. To reduce the likelihood of: Crown fire development within the zone; and/or Spot fire ignition potential from the zone.	Zone width related to suppression objectives and dependant:
Land	To meet relevant land	As per the land management	As appropriate to achieve land



Zone	Purpose	Suppression Objectives (s)	Zone characteristics
Management Zone (LMZ)	management objectives in areas where APZ's or SFAZ's are not appropriate.	and fire objectives of the responsible land management agency.	management eg. heritage and/or fire protection eg. broad scale mosaic burning objectives.
		To reduce the likelihood of spread of fires.	
		To undertake mosaic burning.	
Fire Exclusion Zone (FEZ)	To exclude bushfires	N/A	Variable dependant on size of fire sensitive area requiring protection.



Figure 5 Singleton Bushfire Risk Management Plan

**Figure 5** displays the context of the site in relation to other assets included in the BFRMP. The red hatching represents human residential, blue hatching represents Strategic Fire Advantage Zones and orange lines are Asset Protection Zones.

The Singleton BFMC includes a series of treatment actions available for implementation at any particular site exposed to a bushfire threat. **Table 6** describes the available treatment actions.

Table 6 Asset specific treatments used in the Singleton BFMC area

Strategy	Targeted treatments used in the BFMC		
Ignition Management	<ul> <li>Limit, restrict or manage access to potential ignition areas.</li> <li>Enact fire restriction protocol when Fire Danger Rating is greater than high.</li> </ul>		
Hazard Reduction	<ul> <li>Maintain APZ</li> <li>Inspect and maintain APZ as required</li> <li>Implement SFAZ burning strategies</li> <li>Management burns after harvesting operations</li> </ul>		



Strategy	Targeted treatments used in the BFMC
	Implement firebreak/easement maintenance program
Community Education	<ul> <li>Conduct community education programs e.g. targeted community meetings, school visits etc.</li> </ul>
	Review and provide advice for fuel management plans
Property Planning	Assist with preparation of emergency/relocation plan
. reperty r tarring	Review and update existing fire relocation plan
	Inspect and maintain fire trail network
	Develop management guidelines for IMT's
Preparedness	Prepare Pre Incident Plan
, reparediness	Property Identification Project (PIP)
	Provide training and resources for CFU
	Undertake building maintenance works



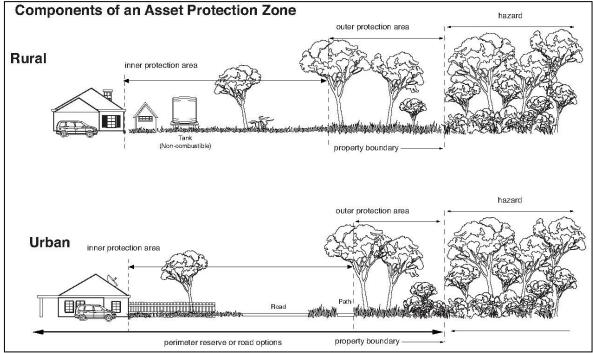
#### 3.0 Bushfire Protection Measures

#### 3.1 Asset Protection Zones

An APZ is an area surrounding a development that is managed to reduce the bushfire hazard to an acceptable level to mitigate the risk to life and property. The required width of the APZ varies with slope and the type of hazard. An APZ can consist of both an Inner Protection Area (IPA) and an Outer Protection Area (OPA). The respective IPA and OPA widths for the required APZs are as detailed in **Table 7**. An APZ can include the following:

- lawns;
- discontinuous gardens;
- swimming pools;
- driveways;
- unattached non-combustible garages with suitable separation from the dwelling;
- open space / parkland; and
- car parking.

Figure 6 Components of an APZ (PBP 2006)



#### 3.1.2 IPA (Inner Protection Area)

The IPA extends from the edge of the OPA to the development. The IPA aims to ensure that the presence of fuels which could contribute to a fire event / intensity, are minimised close to the development. The performance of the IPA must be such that:

- there is minimal fine fuel at ground level which could be set alight by a bushfire; and
- any vegetation in the IPA does not provide a path for the transfer of fire to the development that is, the fuels are discontinuous.



The presence of a few shrubs or trees in the IPA is acceptable provided that they:

- do not touch or overhang any buildings;
- are well spread out and do not form a continuous canopy;
- are not species that retain dead material or deposit excessive quantities of ground fuel in a short period or in a danger period; and
- are located far enough away from any dwelling so that they will not ignite the dwelling by direct flame contact or radiant heat emission.

Woodpiles, wooden sheds, combustible material storage areas, large areas / quantities of garden mulch, stacked flammable building materials etc. are not be permitted in the IPA.

#### 3.1.3 **OPA (Outer Protection Area)**

The OPA is located adjacent to the hazard. Within the OPA any trees and shrubs should be maintained in a manner such that the vegetation is not continuous. Fine fuel loadings should be kept to a level where the fire intensity expected will not impact on adjacent developments.

#### 3.1.4 Determining the Appropriate Setbacks

The site lies within the Singleton LGA and therefore is assessed under a FDI rating of 100. In accordance with Table A2.4 and Table A2.7 within PBP (2006), the appropriate width setbacks have been calculated based on the topography and the vegetation on and around the site. Refer to **Table 7** for required APZs. Based on the determined slope and vegetation classifications, an APZ greater than 25m will not be required for any proposed lot.

Vegetation Required APZ APZ Components (Table A2.7 PBP 2006) Slope Classification (PBP 2006) Forest Flat/Upslope 20m 10m IPA + 10m OPA Forest 25m 10m IPA + 15m OPA 0-<5° Downslope Woodland 10m NA Flat/Upslope Woodland NA 0-<5° Downslope 15m Regenerating Forest Flat/Upslope 20m 10m IPA + 10m OPA Regenerating Forest 0-<5° Downslope 25m 10m IPA + 15m IPA

**Table 7 Required APZ** 

Note: Section 2 classified vineyards as Low Threat Vegetation in line with PBP 2006, and as such no APZ is required for this vegetation type. Section A2.3 of Appendix 2 in PBP 2006 states that vineyards are not considered a hazard and can be included within an APZ as they are a reduced vegetation type.



#### 3.2 Dwelling Design and Construction

Building design and the materials used for construction of future dwellings should be chosen based on the information contained within AS3959-2009, and accordingly the designer/architect has been made aware of this recommendation. The dwelling plans should be checked by the architect to confirm they meet the relevant Bushfire Attack Level (BAL) as detailed in AS3959-2009.

The determinations of the appropriate BAL are based upon parameters such as weather modelling, fire-line intensity, flame length calculations, as well as vegetation and fuel load analysis. The determination of the construction level is derived by assessing the:

- Relevant FDI = 100
- Flame temperature
- Slope
- Vegetation classification; and
- Building location.

#### 3.2.1 Bushfire Attack Level for the Proposed Development

Using the Addendum: Appendix 3 (NSW Rural Fire Service, 2010), the information relating to vegetation and slope as presented within this report and according to Table 2.4.2 of AS3959-2009 the BAL for the site have been calculated.

Each lot within the proposed development is capable of being provided with BAL 29 or less.

Refer to Table 8 for the BALs calculated for the site.

Table 8 Required BAL (AS 3959-2009)

Vegetation Classification (PBP 2006)	Slope Class	Separation Distance	BAL	Construction Section (AS3959-2009)
	Flat/Upslope	<19m	BAL - FZ	Sect 4, 5, 6, 7, 8 and 9 of AS3959-2009 and Sect A3.7 of PBP Addendum Appendix 3.
		19-<25m	BAL – 40	
Forest		25-<35m	BAL – 29	
		35-<48m	BAL – 19	
		48-<100	BAL – 12.5	
	0-<5° Downslope	<24m	BAL - FZ	
		24-<32m	BAL – 40	
Forest		32-<43m	BAL – 29	
		43-<57m	BAL – 19	
		57-<100m	BAL – 12.5	
Woodland	Flat/Upslope	<12m	BAL - FZ	
		12-<16m	BAL – 40	
		16-<24m	BAL – 29	
		24-<33m	BAL – 19	
		33-<100m	BAL – 12.5	
Woodland	0-<5° Downslope	<15m	BAL - FZ	
		15-<21m	BAL – 40	



Vegetation Classification (PBP 2006)	Slope Class	Separation Distance	BAL	Construction Section (AS3959-2009)
		21-<29m	BAL – 29	
		29-<41m	BAL – 19	
		41-<100	BAL – 12.5	
	0-<5° Downslope	<24	BAL - FZ	
		24-<32m	BAL – 40	
Regenerating Forest		32-<43m	BAL – 29	
		43-<57m	BAL – 19	
		57-<100m	BAL – 12.5	
Regenerating Forest	Flat/Upslope	<19m	BAL - FZ	
		19-<25m	BAL – 40	
		25-<35m	BAL – 29	
		35-<48m	BAL – 19	
		48-<100	BAL – 12.5	

**To Note:** The construction requirements for the next lower BAL than that determined for the site may be applied to an elevation of the building where the elevation is not exposed to the source of bushfire attack. An elevation is deemed to be not exposed to the source of bushfire attack if all straight lines between that elevation and the source of bushfire attack are obstructed by another part of the building.

#### 3.3 Access

In the event of a serious bushfire threat to the proposed development, it will be essential to ensure that adequate ingress/ egress and the provision of defendable space are afforded in the subdivision design. The following summarises the requirements of PBP (2006).

According to PBP (2006), the design specifications for public road require that roads:

- be two-wheel drive all weather roads;
- not be hindered by an overuse of traffic calming devices such as speed humps and chicanes;
- be through roads, but if unavoidable then dead ends should be not more than 200 metres in length, incorporate a minimum 12 metres turning circle and should be clearly sign posted as dead ends;
- the capacity of road surfaces and bridges is sufficient to carry fully loaded fire fighting vehicles (approximately 15 tonnes for areas with reticulated water, 28 tonnes for all other areas). Bridges clearly indicate load rating;
- non perimeter roads comply with table Road widths for Category 1 Tanker;

Curve radius (inside edge metres)	Swept Path (metres width)	Single lane (metres width)	Two way (metres width)
<40	3.5	4.5	8.0
40 – 69	3.0	3.9	7.5
70 – 100	2.7	3.6	6.9
>100	2.5	3.5	6.5

 curves of roads (other than perimeter roads) are a minimum inner radius of 6 metres and minimal in number, to allow for rapid access and egress;



- public roads do not have a cross fall exceeding 3 degrees;
- maximum grade for sealed roads do not exceed 15° and an average grade of not more than 10° or other gradient specified by road design standards, whichever is the lesser gradient;
- have a minimum vertical clearance to a height of 4 metres at all times;
- public roads between 6.5m and 8m wide are no parking on one side with the services located on the side
  to ensure accessibility for any future reticulated water (notably the subdivision is unlikely to be serviced by
  town water supply);
- one way public access roads are no less than 3.5m wide and provide parking within parking bays and locate services outside of the parking bays to ensure accessibility to reticulated water for fire suppression;
- parking bays are a minimum of 2.6 metres wide from kerb edge to road pavement. No services or hydrants are located within the parking bays; and
- that part of the public road directly interfacing the bush fire hazard vegetation should provide roll top kerbing to the hazard side of the road.

Access to the proposed lots will be provided by a public through road extending north to south, connecting to the existing formed Hermitage Road and Old North Road.

Refer to **Appendix 1** for Proposed Layout showing access.

#### 3.4 Water

The site does not have access to a reticulated water supply, as such, must comply with the Acceptable Solutions for non-reticulated water supplies as outlined in Chapter 4 of PBP 2006, including:

- A minimum of 10,000L dedicated water supply must be provided on each lot 1,000-10,000m<sup>2</sup> and a minimum of 20,000L dedicated water supply must be provided on each lot >10,000m<sup>2</sup> for firefighting purposes. The tanks must also be connected to the reticulated water supply at such time if a reticulated water supply is provided to the site (notably the subdivision is unlikely to be serviced by town water supply).
- The water supply must be located within 20m of the future building footprint.
- The water supply must be visible from the public road network or appropriate signage installed to direct emergency personnel to the water supply.
- A 65mm Storz outlet with a Gate or Ball valve is provided and the pipes adequate for water flow and are metal (non-combustible).
- Above ground tanks are manufactured of either concrete or metal and raised tanks have their stands protected, and
- Where provided, all pipework and connections for pumps are non-combustible. If the tank and/or pump
  are located on the hazard side of the building, adequate shielding is provided for the protection of
  firefighters.

#### 3.5 Gas

Any gas should be installed and maintained according to the requirements of the relevant authorities and AS 1596 – 2002. It is expected that the location of gas services will not lead to ignition of surrounding bushland or the fabric of buildings.

Additionally any flammable or hazardous materials are to be stored separately in a suitably bunded area no less than 100m from the nearest identified bushfire threat.



#### 3.6 Fire Fighting Capability

To facilitate quick and efficient action by the Fire Brigade / Rural Fire Service upon arrival, it is recommended that all necessary connections / pumps etc on the property be clearly marked and visible, and in good working order. Stored water tanks will exist on site in which fire fighters can utilise in the event of an emergency. In this regard all stored water tanks should be fitted with a suitable connection – 65mm Storz outlet with a Gate or Ball valve.

#### 3.7 Landscaping

Landscaping should be designed and managed to minimise flame contact and radiant heat to buildings and the potential for wind driven embers to cause ignitions.

In choosing plants for landscaping consideration should be given to plants that possess properties, which help to protect buildings. If the plants themselves can be prevented from ignition, they can improve the defence of buildings by:

- filtering out wind-driven burning debris and embers;
- acting as a barrier against radiation and flame; and
- reducing wind forces.

Consequently landscaping of the site should consider the following:

- meet the specifications of an Inner Protection Area (IPA) detailed in PBP 2006;
- priority given to retaining or planting species which have a low flammability and high moisture content;
- priority given to retaining or planting species which do not drop much litter in the bushfire season and which do not drop litter that persists as ground fuel in the bush fire season; and
- create discontinuous or gaps in the vegetation to slow down or break the progress of fire towards the dwellings.

Specific landscaping commitments from the project include the following features:

- Setbacks which wrap around three sides of the development for bushfire management;
- A combination of hard and soft landscaping;
- An intensive area of planting centred on a contoured garden mound on the southern boundary of the site to provide an effective screening of the development from future residential development; and
- A selection of plants suitable to the landscape objectives based on native species.

#### 3.8 Vegetation Fuel Management

Consideration should be given to vegetation fuel loads present on site with particular attention on APZs.

Careful thought must be given to the type and physical location of any proposed site landscaping. Inappropriately selected and positioned vegetation has the potential to 'replace' any previously removed fuel load.

Bearing in mind the desired aesthetic and environment sought by site landscaping, some basic principles have been recommended to help minimise the chance of such works contributing to the potential hazard on site.



Whilst it is recognised that fire-retardant plant species are not always the most aesthetically pleasing choice for site landscaping, the need for adequate protection of life and property requires that a suitable balance between visual and safety concerns be considered.

It is reiterated again that it is <u>essential</u> that any landscaped areas and surrounds are subject to ongoing fuel management and reduction to ensure that fine fuels do not build up.



#### 4.0 Conclusion and Recommendations

It is clear from this investigation and assessment that the site constitutes Bushfire Prone Land. In accordance with the provisions of PBP 2006, the recommendations outlined within this assessment will substitute as appropriate actions to reduce the risk of damage and/or harm in the event of a bushfire event.

This BTA found the land surrounding the site to support vegetation consistent with Forest and Woodland as described by PBP 2006.

In summary, the following key recommendations have been generated to enable the proposed development to comply with PBP 2006:

- Asset Protection Zones are required but will not be greater than 25m from the nearest bushfire hazard depending on the vegetation classification;
- Future dwellings within the site should have due regard to the specific considerations given in the BCA, which makes specific reference to the Australian Standard (AS3959 – 2009) construction of buildings in bushfire prone areas.
- Roads are to be constructed in accordance with PBP 2006 as outlined in section 3.3 of this report.
- Consideration should be given to landscaping and fuel loads on site to decrease potential fire hazards on site;
- Non-reticulated water supplies must comply with PBP 2006 to provide for firefighting operations, as outlined in section 3.4 of this report; and
- Any future gas connections must be established and maintained in accordance with AS1596 2002.

A review of the site and proposed development layout indicates that compliance with the above recommendations can be achieved or practically implemented without substantial change to the proposed layout or construction methodology.

Finally, the implementation of the adopted measures and recommendations forwarded within this report comply with PBP 2006 and will contribute to the amelioration of the potential impact of any bushfire upon the development, but they do not and <u>cannot</u> guarantee that the area will <u>not</u> be affected by bushfire at some time.



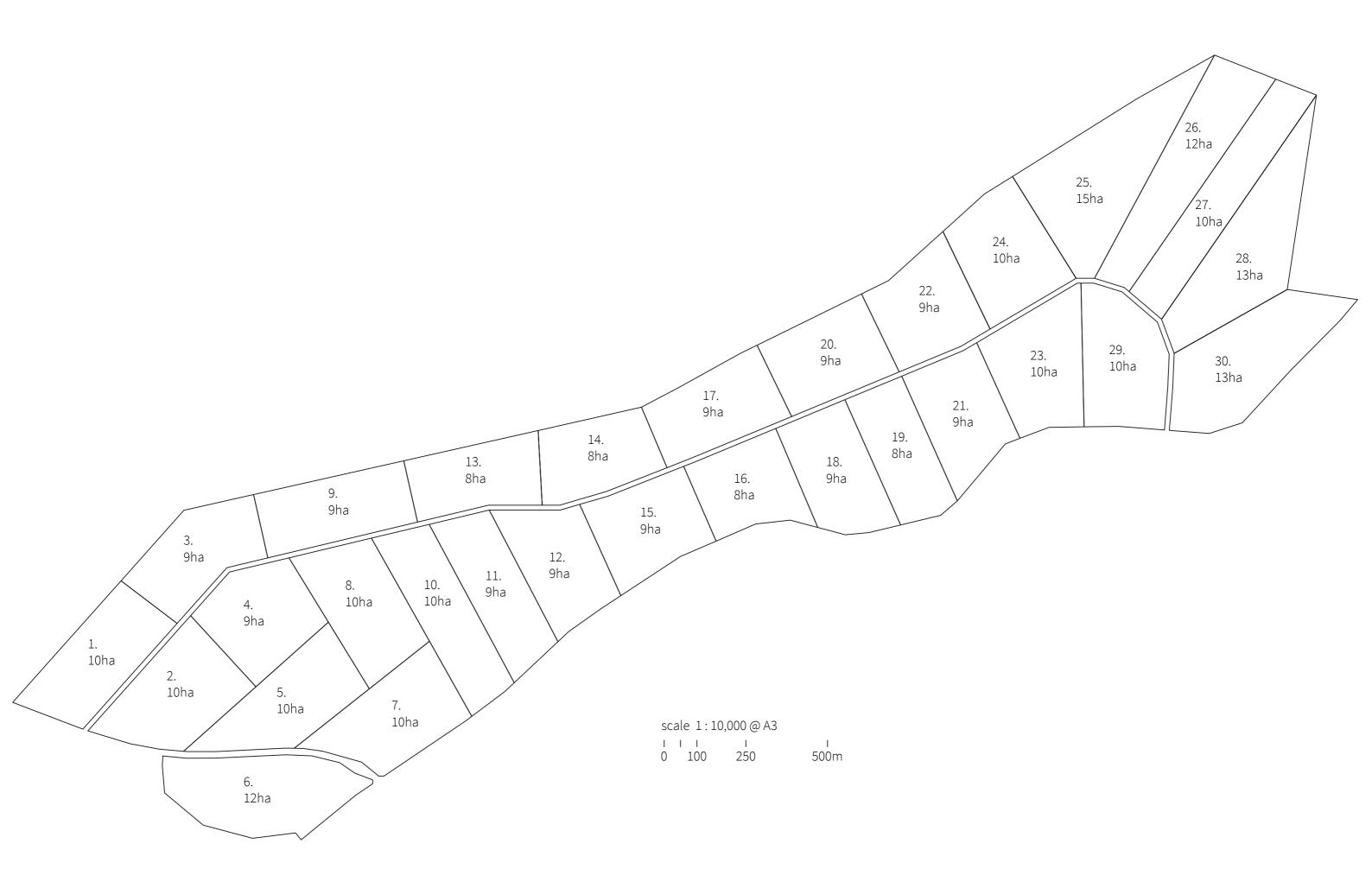
### 5.0 Bibliography

Department of Bush Fire Services (undated). Bush Fire Readiness Checklist.

- NSWFB (1988). Hazard Reduction for the Protection of Buildings in Bushland Areas. New South Wales Fire Brigades.
- NSW Rural Fire Service (1997). *Bush Fire Protection for New and Existing Rural Properties*. September 1997, NSW Government.
- NSW Rural Fire Service (2006). *Planning for Bushfire Protection A Guide for Councils, Planners, Fire Authorities, Developers and Home Owners.*
- NSW Rural Fire Service (2005). Standards for Asset Protection Zones. NSW Rural Fire Service.
- NSW Rural Fire Service (2002). Circular 16/2002: Amendments to the Rural Fires Act 1997 hazard reduction and planning requirements.
- Planning NSW & NSW Rural Fire Service (2001). Planning for Bushfire Protection A Guide for Councils, Planners, Fire Authorities, Developers and Home Owners.
- Ramsay, G., C. and Dawkins, D. (1993). *Building in Bushfire-prone Areas Information and Advice.* CSIRO and Standards Australia.
- Rural Fires and Environmental Assessment Legislation Amendment Act 2002.
- Singleton Bush Fire Management Committee (2011) *Bush Fire Risk Management Plan*. Accessed online from: <a href="http://www.rfs.nsw.gov.au/">http://www.rfs.nsw.gov.au/</a> data/assets/pdf\_file/0016/2608/Singleton-BFRMP.pdf
- Singleton City Council (2013) *Land Zoning Map Sheet LZN\_015*. Accessed online from: http://portal.singleton.nsw.gov.au/eplanning/Pages/plan/Book.aspx?vid=10303%2c10877
- Singleton City Council (2014) *Singleton Bushfire Prone Land Map.* Accessed online from: <a href="http://maps.singleton.nsw.gov.au:8080/Dekho\_External/?map=Bushfire\_Prone\_Land">http://maps.singleton.nsw.gov.au:8080/Dekho\_External/?map=Bushfire\_Prone\_Land</a>
- Standards Australia (2009). AS 3959 2009: Construction of Buildings in Bushfire-prone Areas.



# Appendix I Site Plan





# Appendix 2 AHIMS



# AHIMS Web Services (AWS) Search Result

Your Ref Number : Pokolbin BTA

Client Service ID: 152110

Date: 24 October 2014

RPS Australia East Pty Ltd -Hamilton

Accounts Payable Fortitude Valley PO Box 237

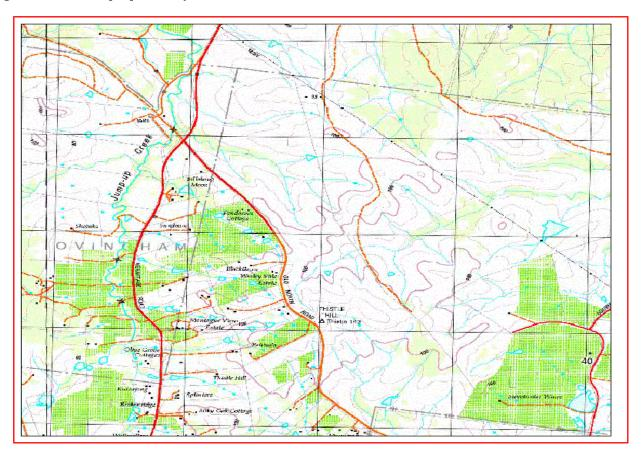
Brisbane Queensland 4006 Attention: Lauren Vanderwyk

Email: lauren.vanderwyk@rpsgroup.com.au

Dear Sir or Madam:

AHIMS Web Service search for the following area at Lot: 5, DP:DP823737 with a Buffer of 0 meters, conducted by Lauren Vanderwyk on 24 October 2014.

The context area of your search is shown in the map below. Please note that the map does not accurately display the exact boundaries of the search as defined in the paragraph above. The map is to be used for general reference purposes only.



A search of the Office of the Environment and Heritage AHIMS Web Services (Aboriginal Heritage Information Management System) has shown that:

- 1 Aboriginal sites are recorded in or near the above location.
- 0 Aboriginal places have been declared in or near the above location. \*

#### If your search shows Aboriginal sites or places what should you do?

- You must do an extensive search if AHIMS has shown that there are Aboriginal sites or places recorded in the search area.
- If you are checking AHIMS as a part of your due diligence, refer to the next steps of the Due Diligence Code of practice.
- You can get further information about Aboriginal places by looking at the gazettal notice that declared it. Aboriginal places gazetted after 2001 are available on the NSW Government Gazette (http://www.nsw.gov.au/gazette) website. Gazettal notices published prior to 2001 can be obtained from Office of Environment and Heritage's Aboriginal Heritage Information Unit upon request

#### Important information about your AHIMS search

- The information derived from the AHIMS search is only to be used for the purpose for which it was requested. It is not be made available to the public.
- AHIMS records information about Aboriginal sites that have been provided to Office of Environment and Heritage and Aboriginal places that have been declared by the Minister;
- Information recorded on AHIMS may vary in its accuracy and may not be up to date. Location details are
  recorded as grid references and it is important to note that there may be errors or omissions in these
  recordings,
- Some parts of New South Wales have not been investigated in detail and there may be fewer records of Aboriginal sites in those areas. These areas may contain Aboriginal sites which are not recorded on AHIMS.
- Aboriginal objects are protected under the National Parks and Wildlife Act 1974 even if they are not recorded as a site on AHIMS.
- This search can form part of your due diligence and remains valid for 12 months.

Email: ahims@environment.nsw.gov.au Web: www.environment.nsw.gov.au